New Mexico's All About Watersheds Portal A Tool for Collaboration

Susan Rich New Mexico State Forestry April 2018

- Why collaborate?
- Examples of successful collaboration
- Tools for collaboration on the <u>All About Watersheds</u> portal
- Questions





Why collaborate?

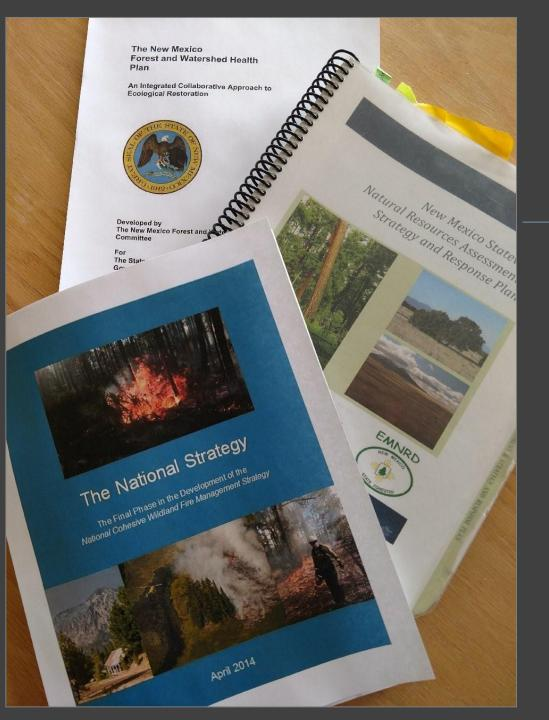
Wicked problems with no clear

- Answer or solution
- Agency with full authority
- Pathways for action

Working together

- Pool resources
- Pool authorities
- Develop action through brainstorming & discussion





Calls for Collaboration

NM Forest and Watershed Health Plan State Forest Action Plan Cohesive Strategy



Who collaborates?

- Tribes, Pueblos, Nations
- State Agencies
 - NM State Forestry & Forest and Watershed Health Office
 - DHSEM
 - ⁻ State Parks, Game and Fish, State Land Office
- Local Agencies
 - County: Fire marshal, emergency manager, planning
 - City
 - Soil and Water Conservation Districts
 - Acequia Associations
- Other logical community groups
 - [–] Fire Departments
 - Rural Water Associations

- Federal Agencies
 - ⁻ USDA: Forest Service, NRCS
 - US DOI: BLM, NPS, FWS, BIA, BOR, USGS
 - ⁻ Other: National Weather Service, FEMA
- Non-governmental Organizations (NGOs)
 - ⁻ Landowner groups (ex: CPLA, Tree Farm, WLA)
 - Land management leadership (ex: TNC, Forest Guild)
 - ⁻ Trust and Conservancy groups
- Individuals
- Professional Organizations
- Institutes / Research



Collaborative Groups in New Mexico

Watershed/Fireshed Groups

- Interagency, inter-organizational
- All jurisdictional approach to landscape
- Planning that leads to action
 - ⁻ Treatment Focus
 - Pools funding and efforts

Firewise Communities

- Locally defined area
- National recognition, or not
- Local committee does assessment, action plan, events, supports treatment





Collaboration in New Mexico

2-3-2 Cohesive Strategy Partnership (2 States – 3 Rivers – 2 Regions)



Collaboration in New Mexico

Greater Santa Fe Fireshed Coalition







What is the All About Watershed Portal?

- A clearinghouse for information about forest and watershed health in New Mexico and the Southwest
- A toolbox for collaboration
- A product built for you by New Mexico State Forestry and the New Mexico Forest and Watershed Restoration Institute

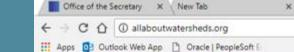


On allaboutwatersheds.org...

- Find local collaborative groups, partners, projects
- Set up your own group workspace
- Find, create, and share resources
- Advertise events
- Post news
- and more...

All for free!





Go to allaboutwatersheds.org



Strategy Workshop

allaboutwatersheds.org/#

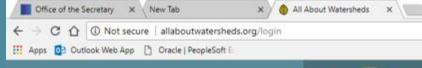
2

tes in

All About Watersheds X

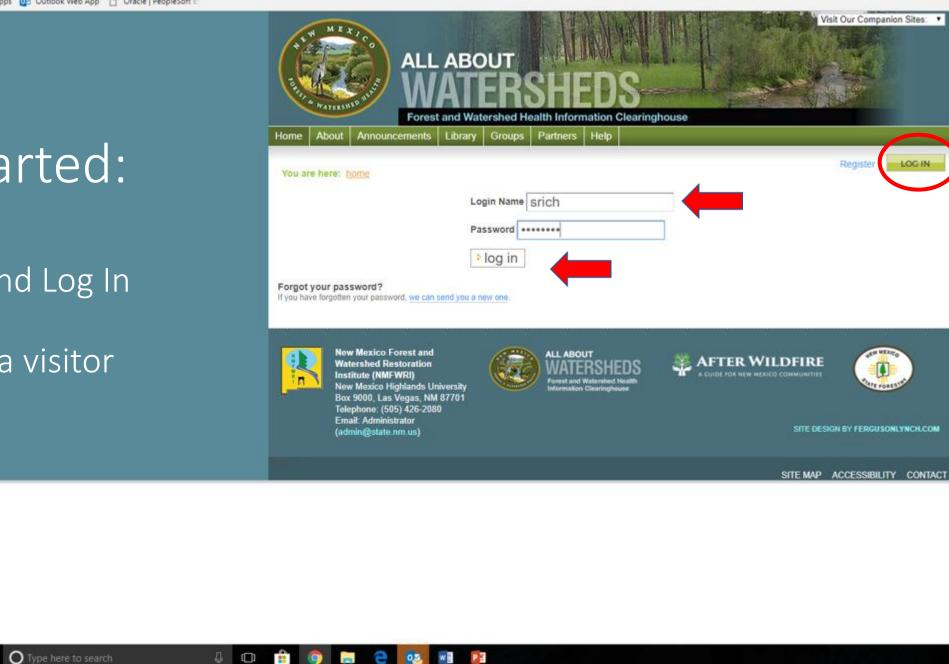
think ahead of the fire





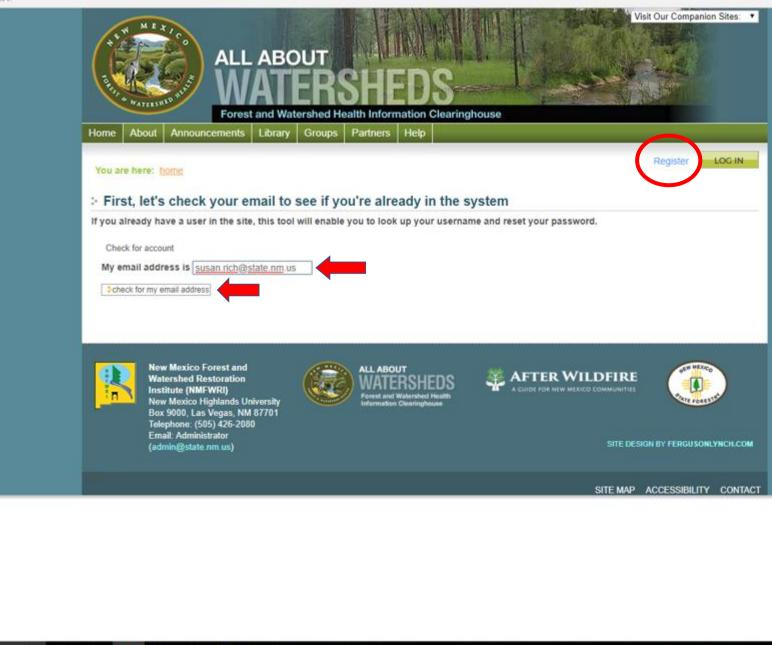
<u>Register</u> and Log In or Search as a visitor

1





Register and Log In or Search as a visitor



P 2

02

<u>Register</u> and Log In or Search as a visitor

You are here:						Registe	LOG IN
No unanterior	una faund matching that areas of	terre Man and some some				50 Scraw-2000	
No usemame	was found matching that email add	ress. You can now create	e a new User.				
Request	a login						
ull Name							
irst and last nam susan	ne:						
his is the name i srich -mail •	ddress. This is necessary in ca	ese the password is lo	st We respect your priv	racy and will not ow	the address away to an	w third narfies or expo	se it anvwhere
susan rich@sta		ise the password is to	isit wa respect your priv	acy, and will bot give	r the address away to an	ly used parties of expo	se it anywhere.
omments •	upper planned upper of the city						
	your planned use of the site ember						
workgroup m							
workdroup m							
oradioup m							



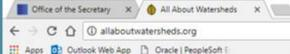
0

÷.

-

P 2

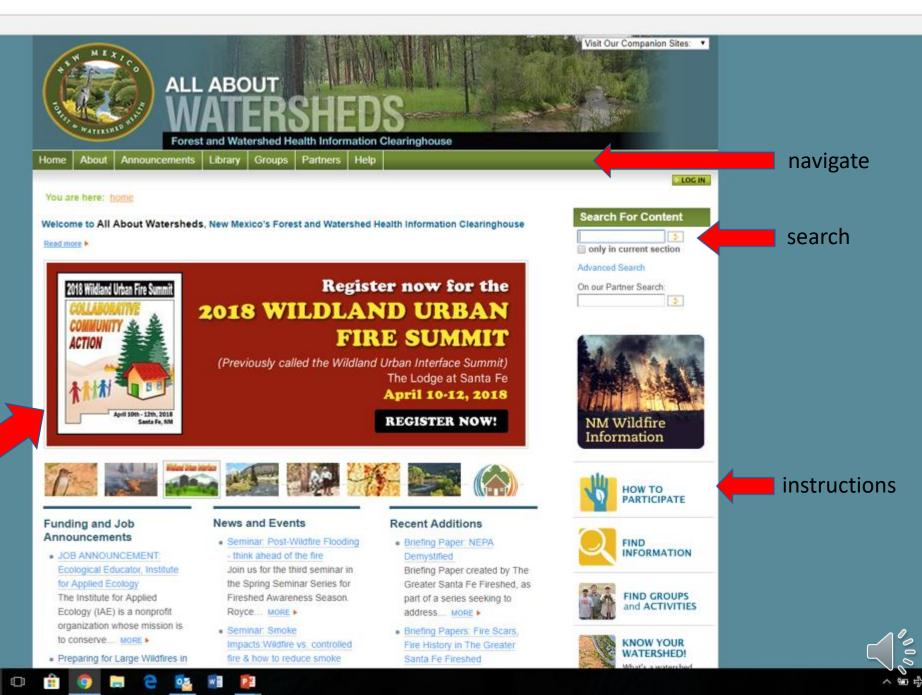
w



Home page:

find your way around

featured **v**



 \leftarrow

allaboutwatersheds.org

New content:

Announcements News & Events Newly posted items



News and Events

Funding and Job

Announcements

JOB ANNOUNCEMENT:

The Institute for Applied

to conserve... MORE >

Ecology (IAE) is a nonprofit

organization whose mission is

Preparing for Large Wildfires in

5 workshops in April 2018 will

introduce participants to a

MORE >

toolkit of online resources...

Preparing for Large Wildfires in

New Mexico - Free Workshops

Free workshops will be held in

five locations around New

Presenters will... MORE >

10 Wilderness Rangers

Rangers to work on five

Request for Bids - Cerro del

Aire Collaborative Forest

The Forest Stewards Guild

seeks applicants to bid on a 75-

More Funding and Job

Announcements

w

acre forest restoration project

2-person... MORE >

Restoration Project

located... MORE >

Job Openings - NM Wild seeks

New Mexico Wild is seeking ten

full-time seasonal Wilderness

Mexico in April 2018.

New Mexico - Free Workshops

for Applied Ecology

Ecological Educator, Institute

- Seminar: Post-Wildfire Flooding - think ahead of the fire Join us for the third seminar in the Spring Seminar Series for Fireshed Awareness Season. Royce.... MORE >
- Seminar: Smoke Impacts:Wildfire vs. controlled fire & how to reduce smoke impacts in your home Come visit the Greater Santa Fe Fireshed Coalition at the next seminar on April 18th at 6pm at REI... MORE >
- Dialogue Board meeting April 12, 2018 Regular business meeting with... MORE >
- Preparing for Large Wildfires In New Mexico - Aztec Workshop, April 17

#1 in a series of workshops designed for agency personnel and community leaders involved in... MORE >

FOREST BOUND: A free immersion and conservation training opportunity for youth FOREST BOUND is a FREE native plant ecology training program for high school age youth, utilizing MORE >

More News and Events

хH

PE

Recent Additions

- · Collaborative Groups, Partners and Projects in New Mexico Spreadsheet with information about collaborative groups and efforts to restore, enhance and... MORE >
- Briefing Paper: NEPA Demystified Briefing Paper created by The

Greater Santa Fe Fireshed, as part of a series seeking to address... MORE >

 Briefing Papers: Fire Scars. Fire History in The Greater Santa Fe Fireshed

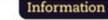
Briefing Paper created by The Greater Santa Fe Fireshed, as part of a series seeking to address... MORE >

WUI Summit 2016 - How to Use the After Wildfire Guide Eliza Kretzmann's PowerPoint

presentation for the 2016 WUI Summit MORE .

 Board meeting minutes - March 8,2018 regular... MORE >

More Recent Additions









KNOW YOUR WATERSHED!

What's a watershed and why should I care - it's where your water comes from.

« April 2018 » Mo Tu We Th Fr Sa Su 2 3 4 5 6 7 8 9 10 11 12 13 14 15 16 17 18 19 20 21 22 23 24 25 26 27 28 29

Manage porfiets

30



へるかな

http://allaboutwatersheds.org/library/news-and-events-inbox/seminar-post-wildfire-flooding-think-ahead-of-the-fire

....



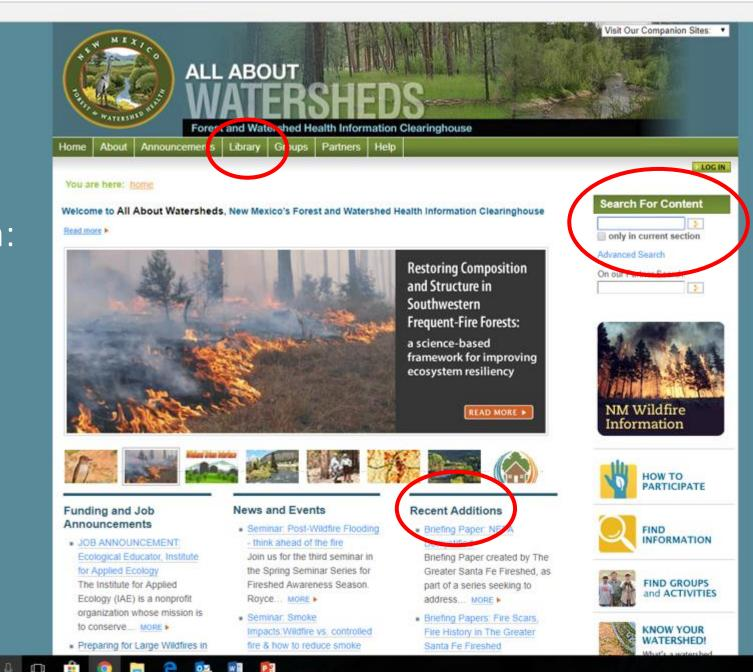
Office of the Secretary X 🖉 🚯 All About Watersheds 🗙 🔪

C 1 (i) allaboutwatersheds.org

Apps 📴 Outlook Web App 🎦 Oracle | PeopleSoft E

4

in the library search box recent additions





O Type here to search Ŧ

へ 第0 品 dx

Θ

 \rightarrow

 \leftarrow

(click to open)

	s in 19	11 100 100	In	for	m
Funding and Job	News and Events	Recent Additions		"	94
Announcements	 Seminar: Post-Wildfire Flooding 	Collaborative Groups, Partners			FI
JOB ANNOUNCEMENT:	think ahead of the fire	and Projects in New Mexico			IN
Ecological Educator, Institute	Join us for the third seminar in	Spreadsheet with information		-	
for Applied Ecology	the Spring Seminar Series for	about collaborative groups and	28	12	FI
The Institute for Applied	Fireshed Awareness Season.	efforts to restore, enhance			ar
Ecology (IAE) is a nonprofit	Royce MORE >	MORE ►		NU.	
organization whose mission is to conserve MORE >	 Seminar: Smoke 	 Briefing Paper, NEPA 	100	134	K
	Impacts:Wildfire vs. controlled	Demystified	200	No.	W
 Preparing for Large Wildfires in 	fire & how to reduce smoke	Briefing Paper created by The	E.	200	Wi
New Mexico - Free Workshops 5 workshops in April 2018 will	impacts in your home	Greater Santa Fe Fireshed, as	K		- ii co
introduce participants to a	Come visit the Greater Santa Fe Fireshed Coalition at the	part of a series seeking to address MORE >	OWNERS.	1.10.1	
toolkit of online resources	next seminar on April 18th at			*.	Apr
MORE >	6pm at REI MORE >	 Briefing Papers: Fire Scars, 	Mo	Tu	We
 Preparing for Large Wildfires in 	 Dialogue Board meeting - April 	Fire History in The Greater Santa Fe Fireshed			
New Mexico - Free Workshops	12, 2018	Briefing Paper created by The	2	3	4
Free workshops will be held in	Regular business meeting	Greater Santa Fe Fireshed, as	9	10	11
five locations around New	with MORE >	part of a series seeking to	16	- 62	18
Mexico in April 2018. Presenters will MORE >	Preparing for Large Wildfires In	address MORE +	23	24	110
	New Mexico - Aztec Workshop,	· WUI Summit 2016 - How to	30	24	20
 Job Openings - NM Wild seeks 	April 17	Use the After Wildfire Guide	30		
10 Wilderness Rangers New Mexico Wild is seeking ten	#1 in a series of workshops	Eliza Kretzmann's PowerPoint			Man
full-time seasonal Wilderness	designed for agency personnel	presentation for the 2016 WUI			
Tan alle boabonal republicab	and all an an and an an all the share of a same	Cummelt warre			

- and community leaders involved in... MORE > FOREST BOUND: A free immersion and conservation
- training opportunity for youth FOREST BOUND is a FREE native plant ecology training program for high school age youth, utilizing ... MORE >

Rangers to work on five

Request for Bids - Cerro del

Aire Collaborative Forest

The Forest Stewards Guild

seeks applicants to bid on a 75-

More Funding and Job

Announcements

02

w

💽 🛛 🗶 🗄

acre forest restoration project

2-person... MORE >

Restoration Project

located... MORE >

-

9

More News and Events

Summit.... MORE >

· Board meeting minutes - March 8, 2018 regular... MORE >

More Recent Additions





http://allaboutwatersheds.org/library/news-and-events-inbox/seminar-post-wildfire-flooding-think-ahead-of-the-fire

i Agence	ि 🥵 🖻 = Insert Page Layout Form	C mulas Data Review View ACROBAT 🖓 Tell me what you want to do	CG38 HO - Collaborative Groups Revised 180122 (2) -	Excel			Rich	, Susan 🖽 –
Image: Series and a ferended Coalition Image: Series and a ferended Coalition Image: Series and a ferended Coalition Image: Series and a ferended Coalition Image: Series and a ferended Coalition Image: Series and a ferended Coalition Image: Series and a ferended Coalition Image: Series and a ferended Coalition Image: Series and a ferended Coalition Image: Series and a ferended Coalition Image: Series and a ferended Coalition Image: Series and a ferended Coalition Image: Series and a ferended Coalition	Painter B I U - 🕀 - 🗘	• ▲ • ■ <td< th=""><th>itional Format as CheckCell Explanatory</th><th> Followed Hy Hyperlink</th><th></th><th>Insert Delete Format</th><th>t ∲ Fill +</th><th>Sort & Find & Filter * Select *</th></td<>	itional Format as CheckCell Explanatory	Followed Hy Hyperlink		Insert Delete Format	t ∲ Fill +	Sort & Find & Filter * Select *
B C D E F G H M N Introduction of the production	AILABLE Updates for Office are ready	to be installed, but first we need to close some apps. Update now						
Last update: :anuary 22, 2013 Regional Collaborative Group Kines of Group Mission/ Purpose Contact info Weshilts minus Last collaborative Group Lundscape Scale Restoration in Unit 18E Geographic Area of Concern Contact info Weshilts MisS Didukt VISS National Group Arimas Watershed To protect and improve the quality of water resources; to benefit the Animas Scorero and Carton County The full AVP is a diverse, grassroots group of individual for colserado, have diverse divers	i × ✓ ∱ Greater	Santa Fe Fireshed Coalition						
Last update: :anuary 22, 2013 Regional Collaborative Group Kines of Group Mission/ Purpose Contact info Weshilts minus Last collaborative Group Lundscape Scale Restoration in Unit 18E Geographic Area of Concern Contact info Weshilts MisS Didukt VISS National Group Arimas Watershed To protect and improve the quality of water resources; to benefit the Animas Scorero and Carton County The full AVP is a diverse, grassroots group of individual for colserado, have diverse divers								
Last update: :anuary 22, 2013 Regional Collaborative Group Kines of Group Mission/ Purpose Contact info Weshilts minus Last collaborative Group Lundscape Scale Restoration in Unit 18E Geographic Area of Concern Contact info Weshilts MisS Didukt VISS National Group Arimas Watershed To protect and improve the quality of water resources; to benefit the Animas Scorero and Carton County The full AVP is a diverse, grassroots group of individual for colserado, have diverse divers					4	9		10
Regional Cubecontine General Contact Info News descent News descent Name of Group Mission/Purpos Geographic Area of Concern Contact Info News bits NAMS Stocrero Geographic Area of Concern Chairman Doug Explain Let Collaborative Group Landszape Scale Restoration in Unit 18E Were Mountains, Pelona Mountains, Info Chairman Doug Explain N/A Scorro Guila Animass Watershed Partnership To protect and improve the quality of water resources; to benefit the Animas River, now and in the future. Our values inspire us to create a communities of the boothem ulte Tribe, and group of individuals from Colorado, resources, und make informed decision basins Watershed are united to keep the river heating resources, and make informed decision basins Watershed are united to keep the river heating resources and future integration that the diverse communities of the bits Ochama Watershed are united to keep the river heating resources and future integrative discussed basins Watershed are united to keep the river heating resources and future integrative discussed basins Watershed are united to keep the river heating resources and future integrative discussed basins Watershed Roup of conservation-minified fation sources and future integrative discussed bits in Mish Keep Cualified and Survey of conservation-minified fation sources and watersheep integrative discussed and nothem River Mexico for the benchamas group of individuals from Colorado/New Mexico Basin decision dontom Mish Roup Alexander Main Basin Alexander Basin decis dontom Riveres group of individuals from Colorado/New M	В	c	b	E.		G	н	MN
Name of Group Mission/ Purpose Geographic Acte of Concern Contact Info Weeble NMSF Dictric Forest 16E Collaborative Group Landscape Scale Restoration in Unit 16E Ludra Mountains, Pelona Mountains in Scorro and Catron County Scorro and Catron County N/A Scorro Gila Animas Watershed To protect and improve the quality of water resources; to benefit the Animas River, now and in the future. Our values inspire us to create a community- consensus, use all available data sources, and make informed decisions based on sub science. Our values inspire us to create a community- tre to consensus, use all available data sources, and make informed decisions based or consensus, use all available data sources, and make informed decisions based or consensus, use all available data sources, and make informed decisions based or consensus, use all available data sources, and make informed decisions based or consensus, use all available data sources, and make informed decisions based or consensus, use all available data sources, and make informed decisions based or consensus, use all available data sources, and make informed decisions based or consensus data data duters communities of the Animas watershed are united to keep the river healthy, productive, and funit source the Use Mountain Strence Output to source the data data data data data data data dat	Last update: January 22, 2018		Collaborative Grou	ıps				
Life Collaborative Group Landscape Scale Restoration in Unit ISE Lifer Mountains, Perion Mountains, in doubt and, in the state, marks in Scorer and Catron County N/A Scorer Gilla Animas Watershed Partnership To protect and improve the quality of water resources; to benefit the Animas River, now and in the future, Our values inspire us to create a community- protects involving it stateholders in which we operate which we operate it stateholders in which we operate which we operate where we marks, the Southern Ute Tribe, and source server, and make informed decisions based on source server, our value all available data sources, and make informed decisions based on source server, we all available data sources, and make informed decisions based on source server, our vision is that helders to unitise of the Animas River, now and the future. Our vision is that helders the diverse or manufies of the Animas River, now and states. County vision is that helders to unitise of the Animas River, now and states. County vision is that helders to upper the diverse or manufies of the Animas watershed are united to keep the river healthy, productive, and funitise watershed swhich group of conservation-minded landowners committed to embracing and practicing responsible land, water and wuldlift estewardship in southerm and the Kavajo-Blanco Kivers with the Soc. Socera and the Kavajo-Blanco Kivers with the Soc. Socera and the Kavajo-Blanco Kivers with the Socera and the Kavajo-Blanc	Name of Group	Mission/ Purpose	Geographic Area of Concern	Contact Info	Website	NMSF District		
Animas Watershed River, now and in the future. Our values inspire us to create a community-based collaborative process involving all stakeholders in which we operate based collaborative process involving all stakeholders in which we operate based collaborative process involving all stakeholders in which we operate based collaborative process involving all stakeholders in which we operate based collaborative process involving all stakeholders in which we operate based collaborative process involving all stakeholders in which we operate based collaborative process involving all stakeholders in which we operate based content to the Southern Ute Tribe, and group of individuals from Colorado, New Mexico, the Southern Ute Tribe, and group of individuals from Colorado, New Mexico, the Southern Ute Tribe, and group of individuals from Colorado, New Mexico, the Southern Ute Tribe, and group of individuals from Colorado, New Mexico, the Southern Ute tribe, and group of individuals from Colorado, New Mexico, the Southern Ute ribe, and group of individuals from Colorado, New Mexico, the Southern Uter individuals from Colorado, New Mexico, the Southern Uter individuals from Colorado, New Mexico, the Southern Uter individuals from Colorado, New Mexico, the Rio Chama. Animas Watershed Animas Watershed Chama San Juan Cebolla-Nutrias Watershed Forest Service and Bureau of Land Management Grazing Permittees and SWCD, NMED, NMSF, NMSGF, & NMACD Cebolla and Nutrias Watersheds which are tributaries to the Rio Chama. Image Watershed group of conservation-minded landowners committed to embrazing and practicing responsible land, water and wildlife stewardship in southern colorado. Span ste Colorado/New Mexico Emily Hohman, Executive Director, emily, chamapeak@grmail.com or chamapeak@grmail.com 970.334.8174 Ch	16E Collaborative Group	Landscape Scale Restoration in Unit 16E		doug.boykin@state.nm.us	N/A	Socorro	Gila	
Cebolia-Nutrias Watershed Group Private Landowners. Collaborating with NRCS, Upper Chama SWCD, NMED, NMSF, NMDGF, & NMACD A diverse group of conservation-minded landowners committed to embracing and practicing responsible land, water and wildlife stewardship in southern colorado / New Mexico border, headwaters of the Rio Chama and the Navajo-Blanco Rivers with the San Juan Diversion. Partners Projects Partners Projects Projects Projects Private Landowners. Collaborating with NRCS, Upper Chama SWCD, NMED, NMSF, NMDGF, & NMACD Chama Peak Land Alliance Private Landowners. Collaborating with NRCS, Upper Chama SWCD, NMED, NMSF, NMDGF, & NMACD A diverse group of conservation-minded landowners committed to embracing and practicing responsible land, water and wildlife stewardship in southern colorado/New Mexico border, headwaters of the Rio Chama and the Navajo-Blanco Rivers with the San Juan Diversion. Partners Projects Project		River, now and in the future. Our values inspire us to create a community- based collaborative process involving all stakeholders in which we operate by consensus, use all available data sources, and make informed decisions based on sound science. Our vision is that the diverse communities of the Animas	group of individuals from Colorado, New Mexico, the Southern Ute Tribe, the Ute Mountain Ute tribe, and			Chama	San Juan	
A diverse group of conservation-minded landowners committed to embracing and practicing responsible land, water and wildlife stewardship in southern Colorado / New Mexico border, headwaters of the Rio Chama and the Navajo-Blanco Rivers with the San Juan Diversion. emily.chamapeak@gmail.com or chamapeak@gmail.com or chamape	Cebolla-Nutrias Watershed Group	Private Landowners. Collaborating with NRCS, Upper Chama SWCD, NMED,		aguasnortenas@gmail.com	N/A	Chama	Carson	
Partners Projects Image: Constraint Gue Malent	Chama Peak Land Alliance	and practicing responsible land, water and wildlife stewardship in southern Colorado and northern New Mexico for the benefit of our tri-cultural heritage	border, headwaters of the Rio Chama and the Navajo-Blanco Rivers with the	emily.chamapeak@gmail.com or chamapeak@gmail.com. 231-357- 4952		Chama	Grande, San	
oups Partners Projects 🕘					7			
				APOPTITORY INTER MOURS				
	Groups Partners Projects	•		[[] [

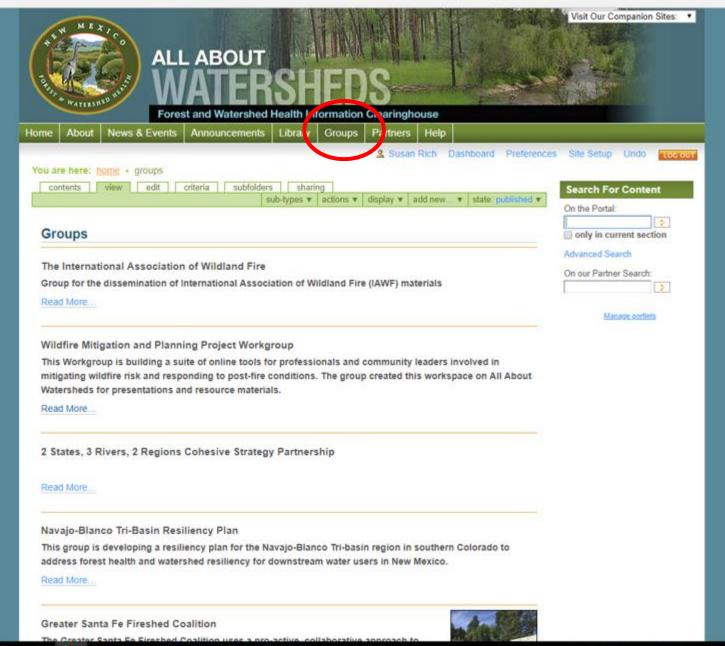


Office of the Secretary X G Groups — All About Wat X

C 1 (i) allaboutwatersheds.org/groups

Apps 📴 Outlook Web App 🗋 Oracle | PeopleSoft E

4



000

O Type here to search

0 🗘 💼

Start or join a workgroup

Office of the Secretary 🗙 🖉 🚯 Wildfire Mitigation and 🗎 🗙 🔪

Outlook Web App 🗋 Oracle | PeopleSoft E

 $\hat{\mathbf{n}}$

() allaboutwatersheds.org/groups/wildfire-mitigation-planning-project-workgroup

Group members create, edit and share resources



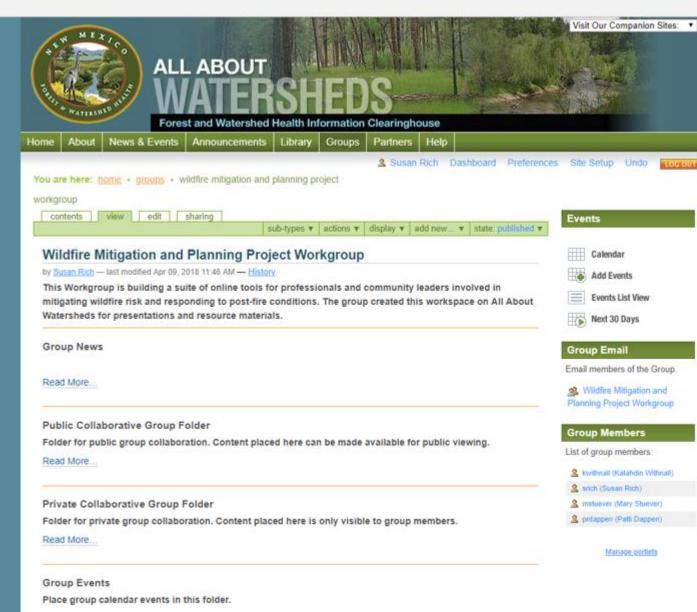
Read More





Group workspace

- news
- file sharing
- calendar
- email



P 2

e

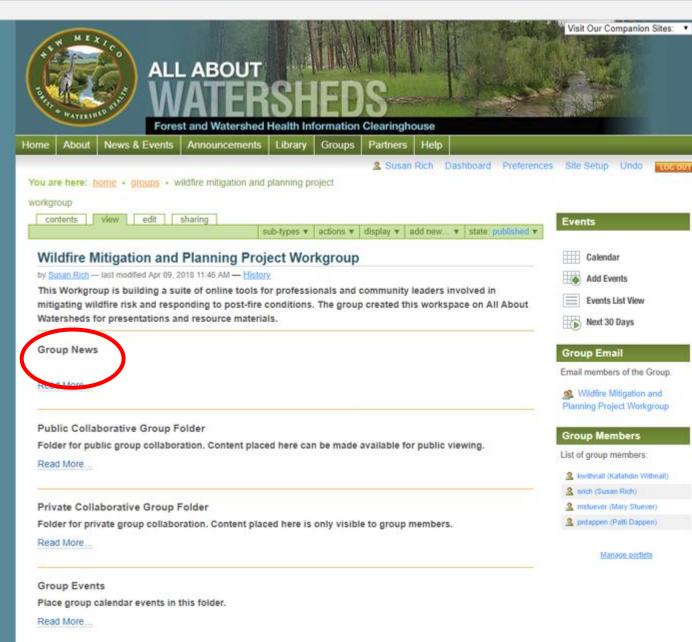
∧ 100 0 4×

🗄 Apps 📴 Outlook Web App 🍈 Oracle | PeopleSoft 🗄

Group workspace

- news
- file sharing

- calendar
- email



* 1 0

>

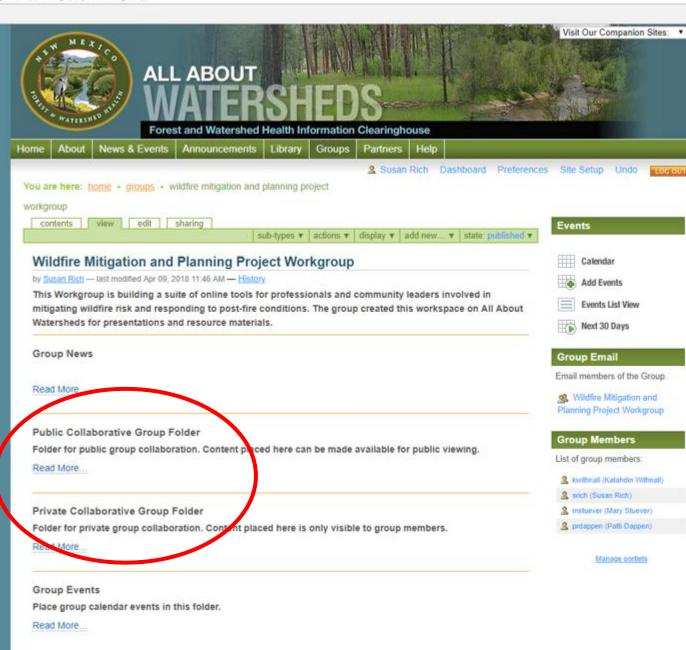


Type here to search

Office of the Secretary X 🖉 🚯 Wildfire Mitigation and E 🗙

Group workspace

- news
- file sharing
- calendar
- email



PE



Outlook Web App C Oracle | PeopleSoft E

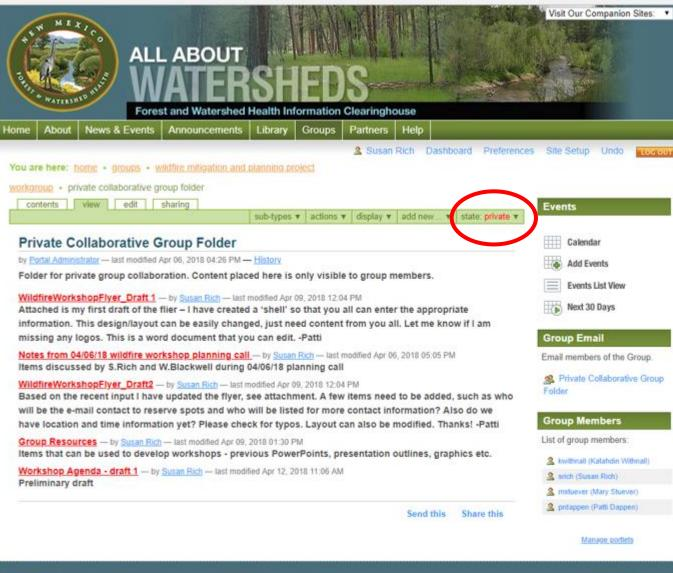
Grice of the Secretary X 🖉 Private Collaborative Gric X

Group workspace

- news

- file sharing: stay private or publish

- calendar
- email



ALL ABOUT

New Mexico Forest and

Watershed Restoration stitute (NMFWRI) New Mexico Highlands University Box 9000, Las Vegas, NM 87701

AFTER WILDFIRE

∧ 100 0 4×

e

O Type here to search

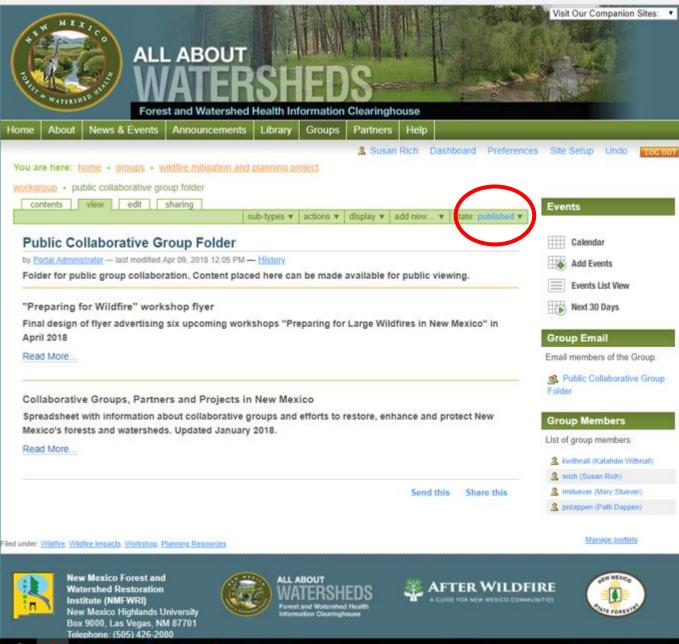
-

....

Office of the Secretary X / 🚯 Public Collaborative Gro X

Group workspace

- news
- file sharing stay private or publish - calendar
- email



e

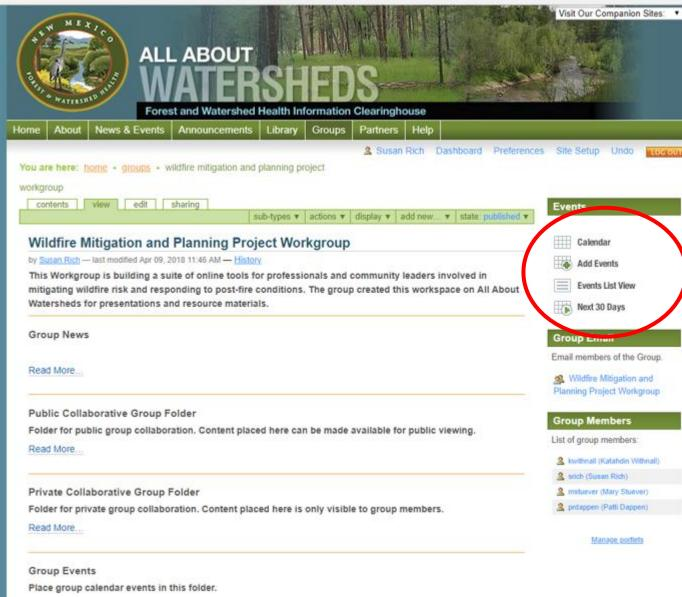
O Type here to search -



Office of the Secretary X 🖉 🚯 Wildfire Mitigation and E 🗙

Group workspace

- news
- file sharing
- calendar
- email



PE

Read More ...

V

e

Events List View Email members of the Group. S Wildfire Mitigation and Planning Project Workgroup **Group Members** List of group members: 2 kwithnall (Katabdin Withnall) 2 mstuever (Mary Stuever) pntappen (Patti Dappen)

Manage portiets



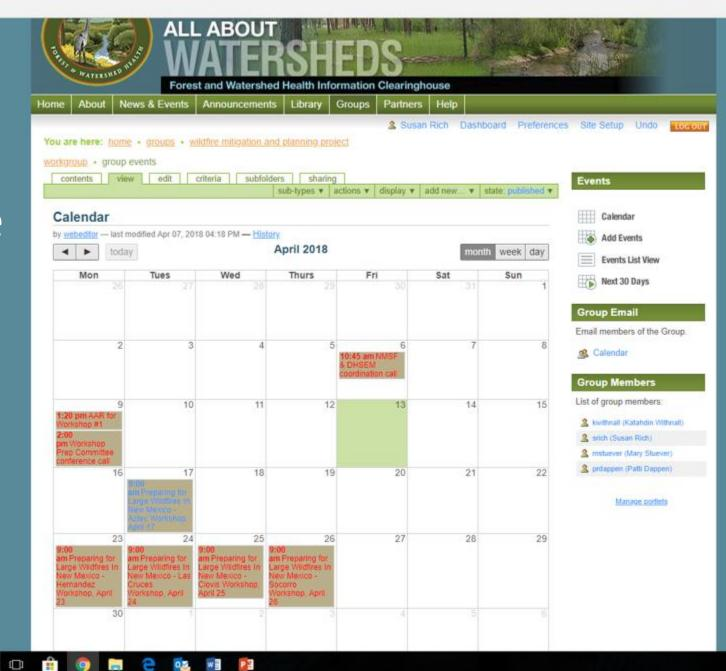
C
 O allaboutwatersheds.org/groups/wildfire-mitigation-planning-project-workgroup/events

👬 Apps 📴 Outlook Web App 🗋 Oracle | PeopleSoft 🗄

Office of the Secretary X OCAlendar - All About W X

Group workspace

- news
- file sharing
- calendar
- email



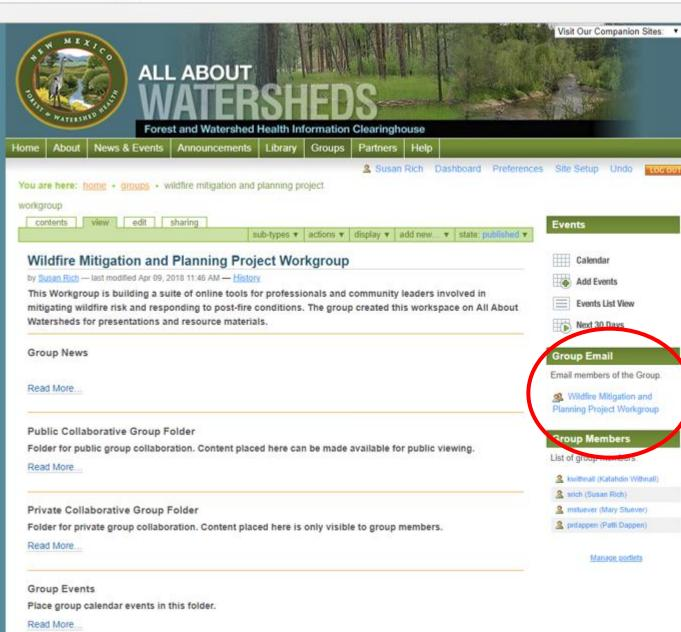
1

X

Office of the Secretary X 🖉 🚯 Wildfire Mitigation and E 🗙

Group workspace

- news
- file sharing
- calendar
- email



- 4 🖸 💼 🧕 🚍 😫 🥸

PE



Group

allaboutwatersheds.org/groups/fwhcg

workspace

Link to related

subgroups &

content

Ø.

- Natural Resources Conservation Service
- New Mexico Association of Conservation Districts
- New Mexico Coalition of Conservation Districts
- New Mexico Department of Agriculture
- New Mexico Department of Game and Fish
- New Mexico Department of Homeland Security and Emergency Management
- New Mexico Environment Department
- New Mexico Forest and Watershed Restoration Institute
- New Mexico Forest Industry Association
- New Mexico Indian Affairs Department
- New Mexico Interstate Stream Commission
- New Mexico Office of the State Engineer
- New Mexico State University Cooperative Extension Service
- Public Sector
- Range Improvement Task Force
- State Land Office
- The Nature Conservancy
- US Fish and Wildlife Service
- US Forest Service

Group Services

- View and Add Group News
- View Group Calendar
- Add Group Calendar Event
- Group Private Collaborative Work Folder
- Group Public Collaborative Work Folder

×⊞

₽ 2

w

02

Related content Project Coordination Task Team

-

J 🗆



allaboutwatersheds.org/groups/cg-project-coord



October 2011. Its purpose is to identify potential landscape scale restoration projects and to coordinate planning, data sharing and funding required to move selected projects forward.

The group is a task team of the New Mexico Forest and Watershed Health Coordinating Group.

NOTE: The Project Coordination Task Team completed its original assignment in 2012. The coordination function of the Task Team was continued by the full Coordinating Group since that time. Members decided to take a new look at identifying statewide priorities during the October 2015 meeting of the Watershed Management Subcommittee/Coordinating Group. NM State Forestry, working with partners, is taking the lead on the next steps for this process. An update will be provided at the January 2016 meeting.

×Ш

w 🛛

Group Services:

- View Group News (RSS)
- Add Group News
- Private GIS & Static Map Folder
- Group Public Folder

Group Private Collaborative Work Folder

Mo Tu We Th Fr Sa Su 2 3 4 5 6 7 8 9 10 11 12 13 14 15 16 17 18 19 20 21 22 23 24 25 26 27 28 29 Manage portlets

+



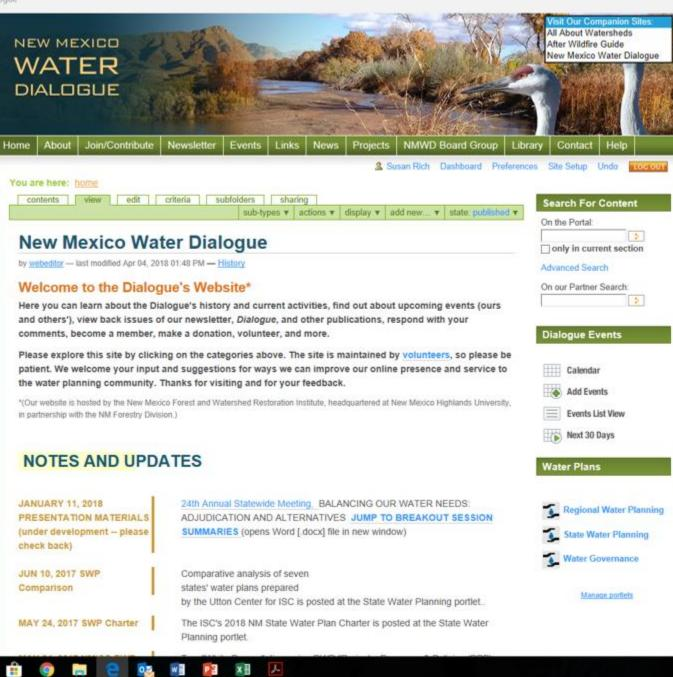
ø

~

O allaboutwatersheds.org/new-mexico-water-dialogue

Nested site

Gives a group a public face with portal functionality



Type here to search

^ ‱ ∯ 4×





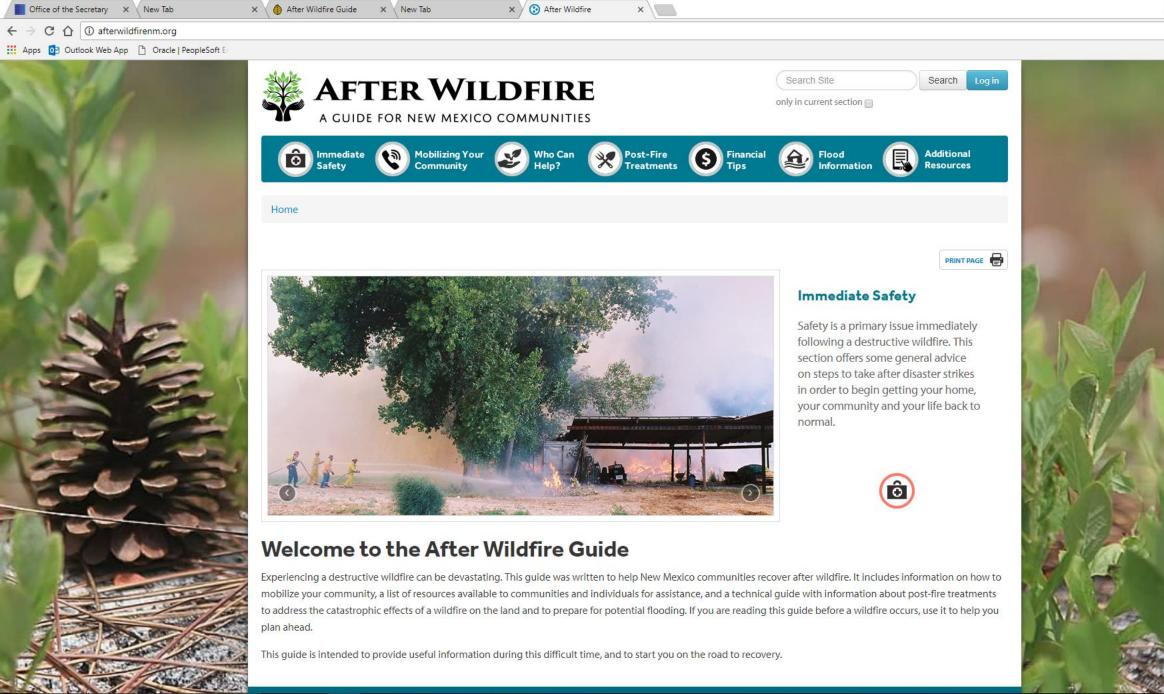












^ 9:21 AM 4/16/2018

Type here to search


🗅 🏦 🧿 🚍 🤮 🥶 📴

Questions?



'Preparing for Large Wildfires in New Mexico' Workshops were implemented under a sub-grant from the New Mexico Department of Homeland Security and Emergency Management (NM DHSEM) with funding provided by the Federal Emergency Management Agency (FEMA). Points of view or opinions expressed are those of the authors and do not necessarily represent the official position or policies of NM DHSEM or FEMA.





Susan Rich susan.rich@state.nm.us 505.345.2080



